Operations Report

October 11, 2024 – November 14, 2024

Main Canal

- Diversions stopped 10/22/24 @8am
- 3 days to run down
- Open all Spill Gates for winter alignment
- Remove Diversion Dam and Olney Creek 10/28/24-11/8/24

Churn Creek Pumps

- System shut down 10/25/24 @ 3pm

Maintenance Season Nov. 11, 2024 – Mar. 30,2025

Staff

- Vegetation management Cut and Spray
- Ditch reshaping
- Pipe repairs
- Waterman/ Slide gate repair/replacement on Main Canal and lateral system
- Trash Screens

Contractors


- Spring Gulch to 3rd St.
- Panorama
- Dead tree removal (ACID assist)
- CAL FIRE crews

See you out there!




<u>Lateral 29</u> Lavoy








Lateral 29 Johns





<u>Lateral 29</u> Kimberly Farms




Lateral 29 Kimberly Rd (rained out-in progress)







<u>Lateral 29.1</u> Kimberly Split (before)





Lateral 29.1 Kimberly Split (after)








Churn Creek Bottom

Green Meadows Ln.




Diversion Dam Removal






Main Canal Project
Spring Gulch









Clear Creek Siphon Grille Fabrication








Clear Creek Siphon Grille Fabrication





Lateral 21 Robinson's Turn out




Lateral 21 (Before)


S-turn on Balls Ferry





Lateral 21 (after) S-turn @ Balls Ferry





CALFIRE Crew


Floyd Ln. to Adams Rd. 4000 ft





Churn Creek Bottom

Behind TA Travel Center (in progress)





The list is long, and days are short.

Together we accomplish great things.

Thank you ALL!!!