Anderson-Cottonwood Irrigation District Operations Report September 11 – October 10

Daily

14-Main canal trash screens

- Clean main diversion trash screen
- Schedule water delivery
- Handle phone calls

River Flows

- 7013 CFS
- 10/11/24-6800CFS
- Ramping down to 5000 CFS by 11/11/24

Main Canal Flows -210CFS

<u>Churn Creek</u> <u>Pumps</u> -55CFS



Grant Funding

- NRCS Lateral 46 Archeological Study 10/2/24. Waiting for Green Light to begin
- WSRCD Started conversations concerning Fuels Mitigation/Fire Break and water conservation grant funding
- Meeting with the Redding Rancheria 10/30/24 to discuss vegetation management options

<u>Dan</u>: "Hey Ben Can you go let a guy into the diversion facility at 5pm? He needs to look at the fish screens." <u>Ben</u>: "No Problem".....<u>Then This</u>





CAL FIRE ISHI – 4000 ft-Cut/Pile until burn season. Expose areas of water loss



CAL FIRE ISHI - 4000 ft-Cut/Pile until burn season. Expose areas of water loss




Chasing Dry Ditches <u>CCB – Green Meadows Ln.</u> – 1100 ft





<u>CCB - Green Meadows Ln.</u> - 1100 ft






Rodent Damage Repair – Gaines Ln.



Homeless Camp Removal - Thomas Dr





Lateral 29 CloggedSiphon – 750 ft





2000ft paracord

Concept bobber(failure)



Actual Bobber











Four successful pulls – 2 upstream – 2 down





Full ditches!!!!





<u>SHUTDOWN- WEATHER</u> PENDING 10/14/24

-Heat wave through Oct. 13-Precipitation unpredictable-Shutdown pushed out to 10/21/24